





This document is a tool to help ensure appropriate due diligence has been taken prior to site clearance/works. Evidence is required to demonstrate all tree clearance has been suitably reviewed and can be justified.

Note: this document should be read in conjunction with the HS2 Tree Panel Terms of Reference

	Name			Signature		Date		
Application made by:	Sustaina Manage MDJV	•				13/01/2023		
Location (Sector/Site Na	me):	Euston Garden West						
LAA/LAP/Site Reference	!	N/A						
Work Package number:		N/A						
Date of Tree Panel:		20/01/2023						
Site Description:		Euston Gardens West						
Reason for clearance:		Clearance required to facilitate the construction of the new LU Interchange, associated works and utilities diversions associated						
Drawing Reference No.:		NA but annotated photographs as below section						
		Yes	No	N/A	Comments			
Has the Stage 1 Surve completed and logged Register	-	Х						
		Yes	No	N/A	Comments			
Has the Stage 2 Surve completed with retent protection measures log the Register	ion and			X				
Have all practicable m negate need for works been investigated? provide details		trees as much as possible.						







Site Sketch/ Diagram / Photos attached:

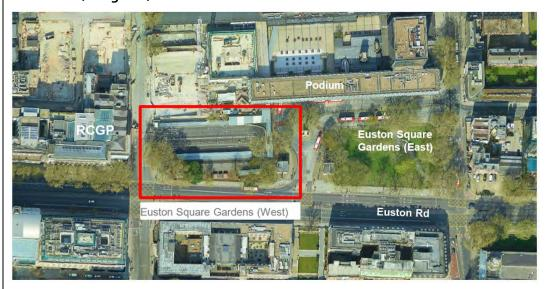


Diagram No.1: Location Plan

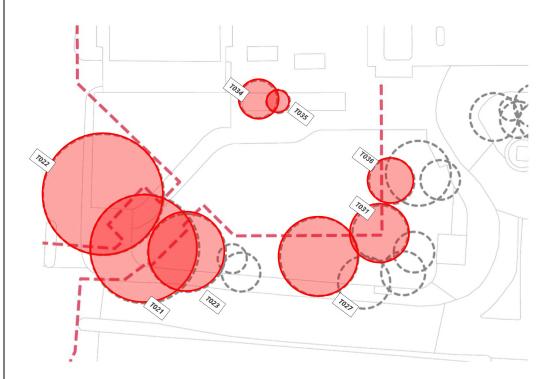


Diagram No2: Euston Square Gardens (West). Tree loss in relation to LU Interchange design










Photograph No1: T022 Cat. A London Plane and T021 Cat. A London Plane




Photograph No2: T023 Cat. B Horse chestnut









Photograph No3: T027 Cat. C Ash




Photograph No4: T031 Cat. C Common Lime









Photograph No5: T036 Cat. B London Plane



Photograph No6: T034 Cat. C London Plane and T035 Cat. C London Plane









Diagram No3: Euston Square Gardens (West). Utilities, LU basement layout and impact on trees




Photograph No7: T024 Cat C London Plan and T025 Cat C London Plane









Photograph No8: T028 Cat. B London plane, T029 Cat. B London plane and T030 Cat. B London plane




Photograph No9: T028 Cat. B London plane, T029 Cat. B London plane and T030 Cat. B London plane









Photograph No10: T037 Cat. B London plane and T038 Cat. B London plane







Trees identified for removal

Tree ID	Species – Common Name (scientific name)	Height (m)	Diameter at Breast Height (DBH) (cm) @1/5m	Age	RPA Radius (m)
T021	London plane (Platanus x acerifolia)	23	112.5	40+	13.5
T022	London plane (Platanus x acerifolia)	23	145	40+	17.4
T023	Horse chestnut (Aesculus hippocastanum)	12	80.5	20+	9.66
T024	London plane (Platanus x acerifolia)	12	40	20+	4.8
T025	London plane (Platanus x acerifolia)	12	30	40+	3.6
T027	Ash (Fraxinus excelsior)	16	81	10+	9.72
T029	London plane (Platanus x acerifolia)	18	45.5	20+	5.46
T030	London plane (Platanus x acerifolia)	15	42	40+	5.04
T031	Common lime (Tilia europaea)	13	57.5	20+	6.9
T034	London plane (Platanus x acerifolia)	13	39	20+	4.68
T035	London plane (Platanus x acerifolia)	13	24	20+	2.88
T036	London plane (Platanus x acerifolia)	15	47	40+	5.64

Trees identified at risk for removal

Tree ID	Species – Common Name (scientific name)	Height (m)	Diameter at Breast Height (DBH) (cm) @1/5m	Age	RPA Radius (m)
T028	London plane (Platanus x acerifolia)	17	54	20+	6.48
T038	London plane (Platanus x acerifolia)	17	67	20+	8.04

Trees to be retained

Tree ID	Species – Common Name (scientific name)	Height (m)	Diameter at Breast Height (DBH) (cm) @1/5m	Age	RPA Radius (m)
T037	London plane (Platanus x acerifolia)	16	81	10+	9.72







Tree Panel Outcomes

	Proposal Endorsed/Not Endorsed:	
Conditions		

Approval Sign off

Name	Organisation	Role	Signature	Date

This permit is not valid or deemed approved without the signatures above.